

JBS&G-57312-124680 L002 - (Acid Sulfate Soil Assessment – Manly Vale) Rev 0

22 October 2019

Cameron Henery, Senior Asset Management Officer Northern Beaches Council c/o Michael Haynes, Director BBF Town Planners Via email: Via email: michael@bbfplanners.com.au

Acid Sulfate Soil Assessment – Passmore Reserve, Manly Vale, NSW

Dear Michael,

1. Introduction and Background

JBS&G Australia Pty Ltd (JBS&G) was engaged by BBF Town Planners on behalf of Northern Beaches Council (Council, the client) to undertake an Acid Sulfate Soil (ASS) Assessment in relation to a Development Application (DA) for new lighting at Passmore Reserve, Manly Vale (the site). The site location is provided in **Figure 1**, and the site layout is provided in **Figure 2**, **Attachment 2**. Sample locations are provided on **Figure 3**, **Attachment 2**, reflecting the locations of the proposed lighting.

Passmore Reserve in Manly Vale is situated south of Manly Creek and north of Campbell Parade. JBS&G is not aware of any previous environmental investigations at the site however other areas along Manly Creek are known to have been disturbed and filled, and there is potential for acid sulfate soil conditions to exist at the site.

JBS&G understand the light pole design and installation will comprise 2 m long x 2 m wide x 0.6 m deep square concrete footing per light pole. Given this, the depth of soil investigation has been limited to the top 1.0 m below ground surface.

2. Objective

The objective of this assessment was to investigate areas designated to confirm whether potential acid sulfate soils (PASS) / ASS will be encountered and to obtain data to assess such conditions that may constrain the proposed development or require management.

3. Scope of Works

The scope of work undertaken by JBS&G in order to achieve the objectives of the assessment included:

- Review of ASS desktop information relating to the site;
- Advance eight hand excavated test holes to a nominal depth of 1.0 m below ground surface (bgs) in eight key locations where accessible (BH01 to BH08) associated with the future excavation works for light pole installation;
- Qualitative field screening of soils to assess PASS conditions (pH_F and pH_{FOX}) at each sample location and soil horizon;
- Collection of soil samples for acid sulfate soil investigation purposes;







- Selected laboratory analysis on soil samples based on field ASS testing for Suspension Peroxide Combined Acidity and Sulphur (sPOCAS); and
- Preparation of a letter report to document the targeted acid sulfate soil assessment results and provide recommendations for ASS management (if required).

4. Desktop Information

4.1 Topography

Review of topographic information obtained from the Spatial Information Exchange Viewer (LPI 2018¹) regional topographic map indicated that the site lies at an elevation of between approximately 2 m Australian Height Datum (AHD) and 4 m AHD. The site exists within a generally flat estuarine plain with gentle regional slopes upwards in the south west toward Campbell Parade.

4.2 Geology and Soils

Reference to the 1:100 000 Geological Series Sydney Geological Survey of NSW Sheet 9130 (DMR 1983), indicates that the site is underlain by Holocene Quaternary alluvial/fluvial deposits. These deposits are characterised by the presence silty to peaty quartz sand, silt and clay with ferruginous and humic cementation in place and common shell layers.

4.3 Acid Sulfate Soils

In accordance with publicly available NSW Department of Planning, Industry and Environment Acid Sulphate Soils Risk Mapping (NSW DPI&E EPI, 2019), the site has been zoned into the following classifications:

North/north-eastern portion of the site (along Manly Vale Creek) has been classified into Class 1, ASS conditions considered likely to be found on and below the natural ground surface;

Central portion of the site has been classified into Class 2, ASS conditions considered likely to be found below the natural ground surface; and

Southwest portion of the site has been classified into Class 5, considered unlikely to contain acid sulfate soil conditions (located within 500m on adjacent class 1-4 land).

Review of the Acid Sulfate Soil Risk Map for Sydney Heads² indicated the site is located in an area of disturbed terrain, including areas historically impacted by reclamation of low-lying wetlands, dredging, mining or urban development.

Acid sulfate soil risk classification mapping is shown on Figure 2, Attachment 2.

5. Sampling Methodology and Laboratory Analysis

A total of eight soil sampling locations were selected targeting areas where excavations for light poles is proposed. The sampling locations are shown on **Figure 3**, **Attachment 2**. Each sample location was manually hand excavated using an extendable hand auger to a maximum depth of 1.0 m bgs. Field soil samples were collected directly from the hand auger and were immediately transferred into sealed zip-lock bags, surrounded by ice within a pre-cooled esky. A new pair of disposable nitrile gloves was used to collect each soil sample.

^{&#}x27;Spatial Information Exchange Viewer', NSW Land and Property Information, Accessed 18 September 2019, https://maps.six.nsw.gov.au/

² 'Acid Sulphate Soil Risk Map Edition Two – Sydney Heads, 1997 1:25 000 (NSW DLWC)

Soil samples were collected at every change in soil horizon. Soil samples were transported under chain of custody conditions to a National Association of Testing Authorities (NATA) accredited laboratory (Eurofins MGT).

Field tests were completed on all samples collected, comprising of mixing a subsample of the soil at a ratio of 1:5 soil to deionised water. The resulting soil suspension was measured for pH with the use of a calibrated pH meter. A second subsample of soil was collected and mixed at a ratio of 1:5 soil to hydrogen peroxide. The resulting suspension was measured for pH (pHOX).

Representative samples were selected for laboratory analysis of sPOCAS based on field test results. The selection of samples for laboratory analysis was based on the pH differences identified during the field tests between the 1:5 water and 1:5 hydrogen peroxide values and visual observations of reactivity i.e. heat generation, bubbles, presence of shells etc. A large pH range or significant pH drop identified during field testing was used as an indicator for the presence of PASS.

5.1 Sampling and Lithological Description

The field investigation program was conducted on 11 September 2019 which included a site inspection, hand excavation and sampling of material from a variety of depths by a trained and experienced JBS&G Environmental Consultant. A total of seven test pits (BH01 to BH07) in targeted location were advanced to 1.0 m bgs between into underlying soils (PASS) **Figure 3, Attachment 2**.

JBS&G note sample location BH08 was inaccessible due to hardstand public footpath.

<u>Visual lithological observations identified a turf underlain by the following:</u>

Black sandy silt (fill) with inclusions of rootlets to depths between surface and 1.0m bgs;

Black silty sand (fill) observed between 0.25-0.40m in BH03;

Grey sand (fill)observed in BH03 and BH04 at depths between 0.40/0.50-1.0m bgs;

Gravelly silt (fill) observed in BH05 at depths between 0.30-0.50 m bgs;

No asbestos, staining or odours were observed within the excavated soils.

No groundwater seepage was observed in any sample location.

A Photographic Log is provided in **Attachment 3** and Soil Profile Logs are provided in **Attachment 4**.

Field screening results identified the following:

- Field analysis was conducted on soil samples taken for ASS analysis by the addition of deionised water with some of the sample and measuring the pH at the moment of addition and again after 5 minutes of mixing. This process was then repeated with hydrogen peroxide, with large drops in pH indicating PASS.
- The largest changes in pH after the addition of hydrogen peroxide were observed at BH001 0.8 m (Δ pH 2), all other landfill pH changed less than 1 pH unit, ranging from Δ –0.3 to Δ 0.9.
- The pH changes after the addition of hydrogen peroxide within the sand fill soils ranged between Δ -0.5 and Δ 0.6.
- No reaction was observed in any of the samples with the addition of deionised water.
- The addition of hydrogen peroxide resulted in slight reactions with minor bubbles being produced. No heat generation was noted.

Full ASS field test results are provided in **Table A, Attachment 5**.

5.2 Soil Analytical Results

Analytical results from the sPOCAS procedure undertaken by the laboratory are summarised in **Table B, Attachment 5)**. Results were compared with adopted site action criteria published in the ASSMAC (1998)³ guidelines.

All laboratory samples reported Titratable Peroxide Acidity (TPA) and Titratable Sulfidic Acidity (TSA) concentrations < 2 mol H+/t within the sand fill material, below the adopted action criterion for coarse soils (based on 1-1000 tonnes disturbed) of 18 mol H+/t.

Sample BH06 0.6-0.7m and BH07 0.5-0.7m reported Titratable Actual Acidity (TAA) levels of 13 mol H $^+$ /t. Peroxide Oxidisable Sulfur (% S_{POS}) in three of the five analysed samples was reported in a range from 0.05 % S_{POS} to 0.0.08 % S_{POS} exceeding the adopted site action criterion for course soils (based on 1-1000 tonnes disturbed) of 0.03 %w/w. Samples BH03 0.6-0.7m and BH04 0.7-0.8m reported % S_{POS} levels below the limit of reporting at <0.02 % S_{POS} within the sand fill.

These results confirm the material from sample location BH06 and BH07, at depths from 0-1.0 m bgs, and from BH01 at depths from 0.80m bgs are Acid Sulfate Soils. Given consistent material types identified across the site, it is assumed ASS/PASS conditions are likely to be encountered during the proposed development works at all sample locations. No laboratory samples were collected from BH02, BH05 and BH08 locations.

5.3 Acid Sulfate Soil Management and Liming Rate

Given identified ASS material reported a sample location BH01, BH06 and BH07, it is recommended that all material excavated from these locations be treated as ASS. The sPOCAS testing procedure found that a maximum "liming" rate of 3 kg CaCO₃ per tonne of stockpiled soils should be applied to neutralise ASS materials. The addition of fine-grained agricultural lime (calcium carbonate (CaCO₃)) commonly known as 'ag lime' is recommended. The calculated liming rates for each sample location is provided in **Table B, Attachment 5.**

After the addition of the neutralising agent the material should be inspected, sampled and analysed to assess the effectiveness of neutralisation and suitability for offsite disposal or onsite retention.

6. Conclusions and Recommendations

Based on the inspection, field tests and review of the laboratory analytical data, and subject to the limitations in **Attachment 1**, the following conclusions are made:

- Field and laboratory analysis of material found there to be PASS/ASS conditions at BH01, BH06 and BH07 sample locations;
- Laboratory samples were not collected from sample locations BH02, BH05 and BH08 however similar material types were observed across the site;
- Given similar material types identified to be widespread across the site, at proposed development depths, ASS/PASS management by neutralisation, with the addition of Ag lime is required for all excavated soils;
- sPOCAS laboratory testing procedure reported the highest liming rate of 3kg CaCO₃ per tonne is required as a starting point to neutralise ASS/PASS material and is therefore recommended this amount of Ag lime be used to neutralise excavated soils.

Stone, Y, Ahern C R, and Blunden B (1998). Acid Sulfate Soils Manual 1998. Acid Sulfate Soil Management Advisory Committee, Wollongbar, NSW, Australia (ASSMAC 1989).

An Acid Sulfate Soil Management Plan (ASSMP) should be prepared to document the
management procedures surrounding disturbed acid sulfate soils during the proposed
development and facilitate the requirements for ongoing field pH testing and liming rate
adjustment during excavation and treatment, including disposal of any excess soils that may
exhibit ASS conditions.

Should you require clarification, please contact the undersigned on 08 8431 7113 or by email afinney@jbsg.com.au.

Yours Sincerely:

Alex Finney

Project Manager, Contaminated Land

JBS&G Australia Pty Ltd

Reviewed/Approved by:

Apbe Ett

Matthew Bennett (CEnvP SC)

Senior Principal, Contaminated Land

JBS&G Australia Pty Ltd

Attachments:

- 1) Limitations
- 2) Figures
- 3) Photographic Log
- 4) Soil Profile Logs
- 5) Data Summary Tables
- 6) Laboratory Reports and Chain of Custody Documentation

Attachment 1 – Limitations

This report has been prepared for use by the client who has commissioned the works in accordance with the project brief only and has been based in part on information obtained from the client and other parties.

The advice herein relates only to this project and all results conclusions and recommendations made should be reviewed by a competent person with experience in environmental investigations, before being used for any other purpose.

JBS&G accepts no liability for use or interpretation by any person or body other than the client who commissioned the works. This report should not be reproduced without prior approval by the client or amended in any way without prior approval by JBS&G, and should not be relied upon by other parties, who should make their own enquiries.

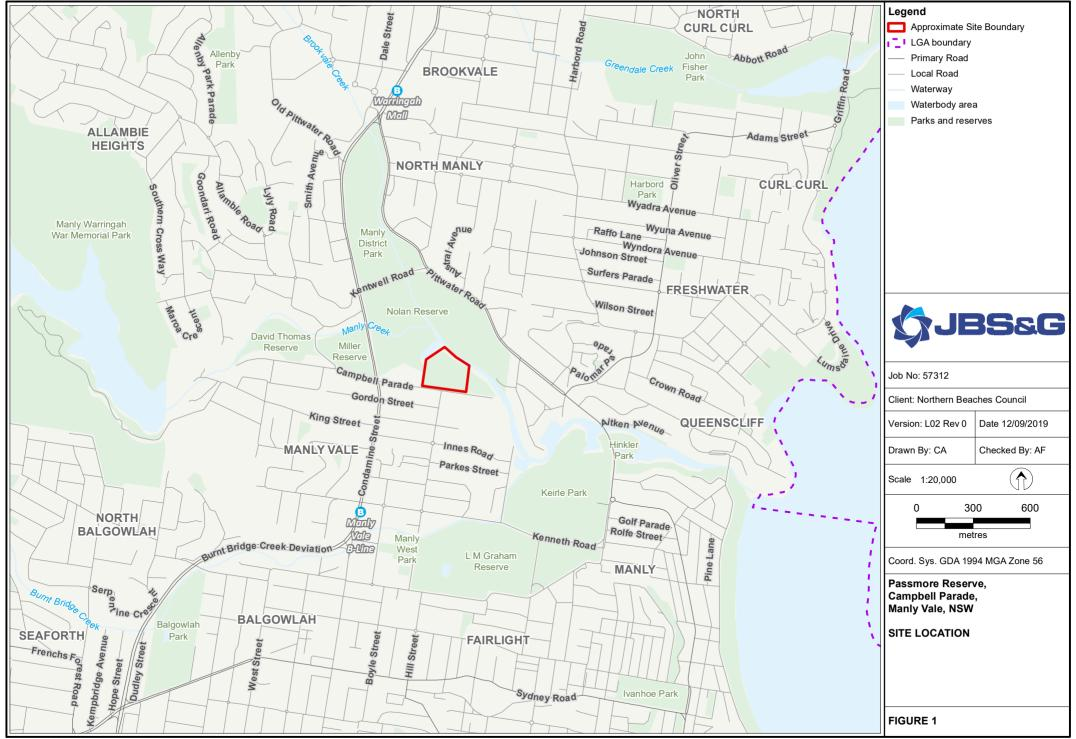
Sampling and chemical analysis of environmental media is based on appropriate guidance documents made and approved by the relevant regulatory authorities. Conclusions arising from the review and assessment of environmental data are based on the sampling and analysis considered appropriate based on the regulatory requirements.

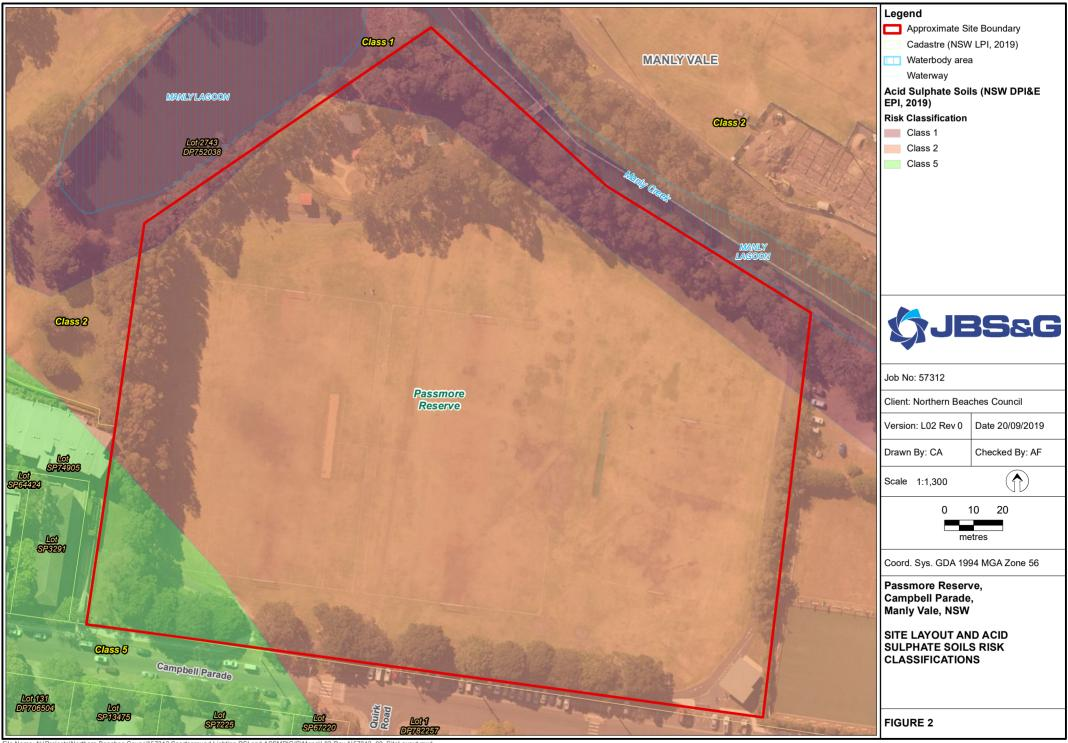
Limited sampling and laboratory analyses were undertaken as part of the investigations undertaken, as described herein. Ground conditions between sampling locations and media may vary, and this should be considered when extrapolating between sampling points. Chemical analytes are based on the information detailed in the site history. Further chemicals or categories of chemicals may exist at the site, which were not identified in the site history and which may not be expected at the site.

Changes to the subsurface conditions may occur subsequent to the investigations described herein, through natural processes or through the intentional or accidental addition of contaminants. The conclusions and recommendations reached in this report are based on the information obtained at the time of the investigations.

This report does not provide a complete assessment of the environmental status of the site, and it is limited to the scope defined herein. Should information become available regarding conditions at the site including previously unknown sources of contamination, JBS&G reserves the right to review the report in the context of the additional information.

Attachment 2 – Figures







Attachment 3 – Photographic Log



Photo 1: Site Overview



Photo 3: BH04 Sample Location



Photo 2: Site Overview



Photo 4: Site Overview

© JBS&G

sour	ce:		
	Original Issue -		
Rev	Description	Drn.	Date

Client: Northern Beaches Council / BBF Town Planners

Project: Passmore Reserve, Manly Vale

Job No:57312

File Name: Acid Sulfate Soil Assessment



Photo 5: Excavated soils exposed at BH01 Location



Photo 7: Excavated soils exposed at BH06 Location



Photo 6: BH01 Location




Photo 8: BH02 Location

© JBS&G

Sour	ce:		
	Original Issue -		
Rev	Description	Drn.	Date

\$JBS&G	Appendix:
--------------------	-----------

Client: Northern Beaches Council / BBF Town Planners

Project: Passmore Reserve, Manly Vale

Job No:57312

File Name: Acid Sulfate Soil Assessment

Attachment 4 – Soil Profile Logs



Project Number: 57312

Client: Northern Beaches Council

Project Name: Passmore Reserve ASS Assessment

Site Address: Passmore Reserve, Campbell Parade, Manly Vale, NSW

Date:11/09/2019Eastings (GDA 94):Logged By:Ryan LillNorthings (GDA 94):Contractor:Zone/Area/Permit#:

Total Hole Depth (mbgs): 1 Reference Level: Ground Surface

Bore Diameter (mm): 100 Elevation (m):

Method	Depth (mbgs)	Contact (mbgs)	Graphic Log	Lithological Class	Lithological Description	Samples Tests Remarks	Additional Observations
Hand Auger	_			Fill	Sandy SILT, black, damp, firm, non-plastic, heterogenous with inclusions of rootlets		No Odour, Staining or Asbestos Observed
	_						Minor rootlets from 0.3 to 0.5
	_						Acid Sulfate Soil Field Screen Undertaken at 0.4 m
	0.5						Acid Sulfate Soil Field Screen Undertaken at 0.6 m
	1.0	1.00			Borehole BH02 terminated at 1m		End of Hole at Program Depth
	-						

BOREHOLE JBSG BOREHOLE - 2017.GPJ GINT STD AUSTRALIA.GDT 18/9/19



Project Number: 57312

Client: Northern Beaches Council

Project Name: Passmore Reserve ASS Assessment

Site Address: Passmore Reserve, Campbell Parade, Manly Vale, NSW

Date:11/09/2019Eastings (GDA 94):Logged By:Ryan LillNorthings (GDA 94):Contractor:Zone/Area/Permit#:

Total Hole Depth (mbgs): 1 Reference Level: Ground Surface

Bore Diameter (mm): 100 Elevation (m):

Method	Depth (mbgs)	Contact (mbgs)	Graphic Log	Lithological Class	Lithological Description	Samples Tests Remarks	Additional Observations
בפקייר היופיו	_			Fill	Gravelly Sandy SILT, brown, damp, firm, non plastic, heterogeneous		No Odour, Staining or Asbestos Observed
	_	0.25		Fill	Silty SAND, black, moist, fine grained, medium dense, heterogeneous.		No Odour, Staining or Asbestos Observed
	0.5	0.40		Fill	SAND, white, moist to wet, fine grained, medium dense, heterogeneous		
	_					BH03_0.6-0.7	Acid Sulfate Soil Field Screen Undertaken at 0.6 m
	_						
	1.0	1.00			Borehole BH03 terminated at 1m		End of Hole at Program Depth
	_						



Project Number: 57312

Client: Northern Beaches Council

Project Name: Passmore Reserve ASS Assessment

Site Address: Passmore Reserve, Campbell Parade, Manly Vale, NSW

Date:11/09/2019Eastings (GDA 94):Logged By:Ryan LillNorthings (GDA 94):Contractor:Zone/Area/Permit#:

Total Hole Depth (mbgs): 1 Reference Level: Ground Surface

Bore Diameter (mm): 100 Elevation (m):

Memod	Depth (mbgs)	Contact (mbgs)	Graphic Log	Lithological Class	Lithological Description	Samples Tests Remarks	Additional Observations
ומות אמפים				Fill	Sandy Gravelly SILT, brown, damp, soft, non plastic, heterogeneous		No Odour, Staining or Asbestos Observed
	_	0.10		Fill	Sandy GRAVEL, grey, medium grained, medium dense, angular, heterogeneous		No Odour, Staining or Asbestos Observed
	_	0.30		Fill	Sandy SILT, brown, damp, firm, non plastic, heterogeneous		No Odour, Staining or Asbestos Observed Acid Sulfate Soil Field Screen Undertaken at 0.4 m
	0.5	0.50		Fill	SAND, grey, wet, fine, well sorted, medium dense, heterogeneous		No Odour, Staining or Asbestos Observed Acid Sulfate Soil Field Screen Undertaken at 0.6 m
	_					BH04_0.7-0.8	
	1.0	1.00			Borehole BH04 terminated at 1m		End of Hole at Program Depth



Project Number: 57312

Client: Northern Beaches Council

Project Name: Passmore Reserve ASS Assessment

Site Address: Passmore Reserve, Campbell Parade, Manly Vale, NSW

Date:11/09/2019Eastings (GDA 94):Logged By:Ryan LillNorthings (GDA 94):Contractor:Zone/Area/Permit#:

Total Hole Depth (mbgs): 1 Reference Level: Ground Surface

Bore Diameter (mm): 100 Elevation (m):

Method	Depth (mbgs)	Contact (mbgs)	Graphic Log	Lithological Class	Lithological Description	Samples Tests Remarks	Additional Observations
Hand Auger	_			Fill	Sandy SILT, black, damp, firm, non plastic with inclusions of trace gravels		No Odour, Staining or Asbestos Observed
	0.5	0.30		Fill	Gravelly SILT, grey/brown, damp, firm, non plastic, heterogeneous		No Odour, Staining or Asbestos Observed Acid Sulfate Soil Field Screen Undertaken at 0.4 m
	-	0.50		Fill	Sandy SILT, black, damp, stiff, non plastic, heterogeneous with inclusions of trace gravels		No Odour, Staining or Asbestos Observed Acid Sulfate Soil Field Screen Undertaken at 0.7 m
	1.0	1.00			Borehole BH05 terminated at 1m		End of Hole at Program Depth

BOREHOLE JBSG BOREHOLE - 2017.GPJ GINT STD AUSTRALIA.GDT 18/9/19



Project Number: 57312

Client: Northern Beaches Council

Project Name: Passmore Reserve ASS Assessment

Site Address: Passmore Reserve, Campbell Parade, Manly Vale, NSW

Date:11/09/2019Eastings (GDA 94):Logged By:Ryan LillNorthings (GDA 94):Contractor:Zone/Area/Permit#:

Total Hole Depth (mbgs): 1 Reference Level: Ground Surface

Bore Diameter (mm): 100 Elevation (m):

Method	Depth (mbgs)	Contact (mbgs)	Graphic Log	Lithological Class	Lithological Description	Samples Tests Remarks	Additional Observations
Hand Auger	_			Fill	Sandy SILT, black, damp, firm to stiff, non plastic inclusions of rootlets for the top 0.3 m. Change to orange mottling at 0.5 m		No Odour, Staining or Asbestos Observed
	0.5						Acid Sulfate Soil Field Screen Undertaken at 0.5 m
	_					BH06_0.6-0.7	Unitertaken at 0.5 m
	1.0	100			Revehole RHOS terminated at 1m		End of Hole at Program Depth
	_	1.00			Borehole BH06 terminated at 1m		End of Hole at Program Depth



Project Number: 57312

Client: Northern Beaches Council

Project Name: Passmore Reserve ASS Assessment

Site Address: Passmore Reserve, Campbell Parade, Manly Vale, NSW

Date:11/09/2019Eastings (GDA 94):Logged By:Ryan LillNorthings (GDA 94):Contractor:Zone/Area/Permit#:

Total Hole Depth (mbgs): 1 Reference Level: Ground Surface

Bore Diameter (mm): 100 Elevation (m):

Method	Depth (mbgs)	Contact (mbgs)	Graphic Log	Lithological Class	Lithological Description	Samples Tests Remarks	Additional Observations
nalid Augel	_			Fill	Sandy SILT, black, damp, firm to stiff, non plastic, trace gravels with inclusions of rootlets for the top 0.3 m.		No Odour, Staining or Asbestos Observed
	_						Change to brown mottling at 0.4
	_						Acid Sulfate Soil Field Screen Undertaken at 0.4 m
	0.5					BH07_0.5-0.6	
	_						Change to moist at 0.6
	_						
	_						
	_						
	1.0	1.00			Borehole BH07 terminated at 1m		End of Hole at Program Depth
	_						

Attachment 5 – Data Summary Tables

Table A: Acid Sulfate Soil Field Test Result Project Number: 57312

Project Name: Passmore Reserve, Curl Curl Acid Sulfate Soil Assessment Client: BBF Town Planners / Northern Beaches Council



				Daio	nin a d		Llurd	luo o o o			•
Soil Sample ID	Sample Depth (m)	Date	Material Description		nised iter	Δ pH DI		lrogen oxide	Δ pH ox	Δ pH ox (f) - pH DI (f)	Visual Observations
					pH (f)		pH (i)			P · O P O	
2012	0.6	11/09/2019	SILT, sandy, firm, damp, black, non plastic, heterogeneous, inslusions of rootlets	5.8	6	-0.2	5.5	5.6	-0.1	0.4	Deionised Water: No reaction observed Hydrogen Peroxide: No reaction observed
BH01	0.8	11/09/2019	SILT, sandy, firm, moist, black, non plastic, heterogeneous, inslusions of roots		6.9	-0.3	5.5	4.9	0.6	2	Deionised Water: No reaction observed Hydrogen Peroxide: Slight reaction with small bubbling.
	0.4	11/09/2019	SILT, sandy, black, stiff, damp, heterogeneous, inclusions of rootlets	5.5	5.5	0	5.6	5.8	-0.2	-0.3	Deionised Water: No reaction observed Hydrogen Peroxide: No reaction observed
ВН02	0.6	11/09/2019	SILT, sandy, black, stiff, damp, heterogeneous, inclusions of rootlets	5.5	5.6	-0.1	5.9	5.8	0.1	-0.2	Deionised Water: No reaction observed Hydrogen Peroxide: No reaction observed
вноз	0.4	11/09/2019	SAND, white, fine, moist to wet, medium dense, homogeneous	6.0	7.1	-1.1	5.8	6.3	-0.5	0.8	Deionised Water: No reaction observed Hydrogen Peroxide: No reaction observed
	0.4 11/09/2019 0.6 11/09/2019		SILT, sandy, brown, damp, firm, non plastic, heterogeneous	5.5	5.7	-0.2	5.6	5.5	0.1	0.2	Deionised Water: No reaction observed Hydrogen Peroxide: No reaction observed
ВН04			SAND, grey, fine, wet, well sorted, medium dense, homogeneous		7.0	-1.1	6	6.1	-0.1	0.9	Deionised Water: No reaction observed Hydrogen Peroxide: Slight reaction with small bubbling.
2005	0.4 11/09/2019		SILT, gravelly, coarse gravels, firm, damp, grey/brown, heterogeneous, non plastic	5.6	5.6	0	5.6	5.5	0.1	0.1	Deionised Water: No reaction observed Hydrogen Peroxide: No reaction observed
BH05	0.7	11/09/2019	SILT, sandy, black, non plastic, stiff, trace gravels	5.7	5.5	0.2	5.5	5.4	0.1	0.1	Deionised Water: No reaction observed Hydrogen Peroxide: No reaction observed
BH06	0.5	11/09/2019	SILT, sandy, black, firm to stiff, damp, non plastic, inclusions of rootlets	5.9	6.1	-0.2	5.7	5.2	0.5	0.9	Deionised Water: No reaction observed Hydrogen Peroxide: Slight reaction with small bubbling.
BH07	0.4	11/09/2019	SILT, sandy, black with brown mottling, firm to stiff, damp, non plastic, trace gravels with inclusions of rootlets	6.0	6.0	0	5.9	5.4	0.5	0.6	Deionised Water: No reaction observed Hydrogen Peroxide: Slight reaction with small bubbling.

Table B: Acid Sulfate Soil Laboratory SPOCAS Analysis Results

Project Number: 57312

Project Name: Passmore Reserve, Manly Vale - Acid Sulfate Soil Assessment



				SPOCAS								Acid S	ulphate Soil	s					Moisture
Analysed Material	sulfidic - Acid Reacted Ca equiv. S% pyrite	Extraneous Material	HCI Extractable Sulfur Correction Factor	sulfidic - TSA equiv. 5% pyrite	<2mm Fraction	>2mm Fraction	Sulfur - Peroxide Oxidisable Sulfur	Acid Neutralising Capacity - Acidity units	Acid trail - Titratable Actual Acidity	Acid trail - Titratable Peroxide Acidity	Acid trail - Titratable Sulfidic Acidity	Liming rate - SPOCAS	Net Acidity (acidity units) - SPOCAS	рн-ксг	хо-на	Acidity - Acid Reacted Calcium	Acidity - Acid Reacted Magnesium	Acidity - Peroxide Oxidisable Sulfur	% Moisture 103oC
%	% S	%	FACTOR	% PYRITE S	G	G	% S	MOL H+/T	MOL H+/T	MOL H+/T	MOL H+/T	KG CACO3/T	MOL H+/T	ph Units	ph Units	MOL H+/T	MOL H+/T	MOL H+/T	%
0.1	0.02	0.1	1	0.02	0.005	0.005	0.02	10	2	2	2	1	10	0.1	0.1	10	10	10	1
							0.03			18	18								
							0.03			18	18								

					%	% S	%	FACTOR	% PYRITE S	G	G	% 5	MOL H+/1	MOL H+/I	MOL H+/I	MOL H+/I	KG CACO3/1	MOL H+/I	pn Units	pn Units	MOL H+/I	MOL H+/1	MOL H+/I	%
EQL					0.1	0.02	0.1	1	0.02	0.005	0.005	0.02	10	2	2	2	1	10	0.1	0.1	10	10	10	1
ASSMAC (1998) Act	ion Criteria (Coarse 1-	1000 tonnes disturbed)										0.03			18	18								
ASSMAC (1998) Act	ion Criteria (Coarse >	1000 tonnes disturbed)										0.03			18	18								
	I	In the second se	I	I	7																			
Sample Location	Sample Depth (m)	Material Type	Sample Date	Lab Report Number																				
BH01	0.8-0.9	Sandy SILT, black, damp to wet, firm, non-plastic, heterogenous with inclusions of rootlets	11/09/2019	676399	100	<0.02	<0.1	2	<0.02	90	<0.005	0.08	-	<2	<2	<2	1	17	6.7	5.6	<10	32	51	40
ВН03	0.6-0.7	SAND, grey, wet, fine, well sorted, medium dense, heterogeneous	11/09/2019	676399	100	0.03	<0.1	2	<0.02	130	<0.005	<0.02	-	<2	<2	<2	<1	<10	6.6	5.9	17	<10	<10	15
BH04	0.7-0.8	SAND, grey, wet, fine, well sorted, medium dense	11/09/2019	676399	100	0.11	<0.1	2	<0.02	130	<0.005	<0.02	73	<2	<2	<2	<1	<10	9.1	7.1	67	<10	<10	14
ВН06	0.6-0.7	Sandy SILT, black, damp, firm to stiff, non plastic inclusions of rootlets for the top 0.3m. Change to orange mottling at 0.5 m.	11/09/2019	676399	100	0.03	<0.1	2	<0.02	110	<0.005	0.05		13	<2	<2	3	46	5.7	5.3	20	<10	33	16
ВН07	0.5-0.7	Sandy SILT, black, damp, firm to stiff, non plastic, trace gravels with inclusions of rootlets for the top 0.3 m. Change to brown mottling at 0.4 m and moist from 0.6 m	11/09/2019	676399	100	<0.02	<0.1	2	<0.02	120	<0.005	0.05	-	13	<2	<2	3	45	5.7	5.4	<10	<10	31	22

Attachment 6 – Laboratory Reports and Chain of Custody Documentation

019522

CHAIN OF CUSTODY



PROJECT NO.: 573)2	PROJECT NO.: 573)2						LABORATORY BATCH NO.:								
PROJECT NAME: Man	y Vale	A55	2550 Nu	ent		SAMPLERS: RC									
PROJECT NAME: Man I	TAT					QC	LEVEL	: NEPM (2013)						
PHONE: Sydney: 02 8245 03	00 Perth: 0	08 9488 01	00 Brisba	ane: 07 3112 2688											
SEND REPORT & INVOICE TO	: (1) adminr	nsw@jbsg.	com.au; (2) a francis @j	bsg.com.	au; (3)	11,	//	@jbsg	g.com.au				
COMMENTS / SPECIAL HANDLING / STO	DMMENTS / SPECIAL HANDLING / STORAGE OR DISPOSAL:												TYPE OF ASBESTOS		
						8							ANALYSIS		
						3							IDENTIFICATION NEPM/WA		
													IDENTIFICA NEPM/WA		
SAMPLE ID	MATRIX	DATE	TIME	TYPE & PRESERVATIVE	pH	(%)							IDE IDE	NOTES:	
BH01-0.8-0.9	Soil	11-9-11		Bag + Ice		+									
BH03_0.6-0.7				0		X									
BH04-0.7-0.8						x									
BHO4-0.7-0.8 BHO6-0.6-0.7 BHO7-0.5-0.8	No. of Manager					4									
BH07-0.5-0.6	V	V		4		X									
	10000														
		I Para													
	4 7 5														
								6/8 5.5							
														TA AND THE STATE OF THE STATE O	
	TOWN IS											500.05	10 (10) (10)	UCE ONLY	
RELINQUISHED BY	(;	CONS	IGNMENT NO	METHOD OF SHIPMENT:		NAN	ΛF· /	RECEIVE	D BY:	ulen	COOLER SEAL - Y		IVING LAB U	USE ONLY: Broken	
NAME: 11-9-11 DATE: Lyan CONSIGNMENT NOTE NO.						DAT	E:	au v.		11/09	COCER SEAL				
OF: JBS&G	OF: JBS&G TRANSPORT CO.					OF:	Bu	rotins	MUT	11/09 11:25 PM	COOLER TEMP	deg C		Broken	
NAME: DATE:		CONS	IGNMENT NO	OTE NO.		NAN OF:	ΛE:	V	DA	(TÉ:	COOLER SEAL - V				
OF:		TRAN	SPORT CO			01.					COOLER TEMP	deg C	3,4-0		
Container & Preservative Codes: P = Pl	ric Acid	Prsvd Vi	al; VS = Sulfu	ric Acid Pr	svd Vial; S = Su	Ifuric Acid Prsvd; Z =	Zinc Prsvd; E = I	EDTA Prsvd; S	ST = Sterile Bottle; O = Other						

IMSO FormsO13 - Chain of Custody - Generic

#676399



Environment Testing Melbourne 6 Monterey Road Dandenong South Vic 3175 16 Mars Road Phone: +61 3 8564 5000 NATA # 1261 Site # 1254 & 14271 Site # 18217 Phone: +61 2 9900 8400 NATA # 1261 Site # 18217 Phone: +61 2 9900 8400 NATA # 1261 Site # 18217 Phone: +61 2 9900 8400 NATA # 1261 Site # 18217

Perth Z/91 Leach Highway Kewdale WA 6105 Phone: +61 8 9251 9600 NATA # 1261 Site # 23736

ABN - 50 005 085 521

e.mail: EnviroSales@eurofins.com

web: www.eurofins.com.au

Sample Receipt Advice

Company name: JBS & G Australia (NSW) P/L

Contact name: Alex Finney

MANLY VALE ASS Project name:

Project ID: 57312 COC number:

Not provided Turn around time: 5 Day

Sep 11, 2019 1:25 PM Date/Time received:

Eurofins reference: 676399

Sample information

- \mathbf{V} A detailed list of analytes logged into our LIMS, is included in the attached summary table.
- \mathbf{V} Sample Temperature of a random sample selected from the batch as recorded by Eurofins Sample Receipt: 3.7 degrees Celsius.
- \mathbf{V} All samples have been received as described on the above COC.
- \square COC has been completed correctly.
- \square Attempt to chill was evident.
- \mathbf{V} Appropriately preserved sample containers have been used.
- \mathbf{V} All samples were received in good condition.
- \mathbf{V} Samples have been provided with adequate time to commence analysis in accordance with the relevant holding times.
- \mathbf{V} Appropriate sample containers have been used.
- \boxtimes Split sample sent to requested external lab.
- \boxtimes Some samples have been subcontracted.
- Custody Seals intact (if used). N/A

Contact notes

If you have any questions with respect to these samples please contact:

Ursula Long on Phone : or by e.mail: UrsulaLong@eurofins.com

Results will be delivered electronically via e.mail to Alex Finney - afinney@jbsg.com.au.

Note: A copy of these results will also be delivered to the general JBS & G Australia (NSW) P/L email address.



ABN - 50 005 085 521 e.mail : EnviroSales@eurofins.com web : www.eurofins.com.au Melbourne 6 Monterey Road Dandenong South VIC 3175 Phone: +61 3 8564 5000

NATA # 1261 Site # 1254 & 14271 Sydney
Unit F3, Building F
16 Mars Road
Lane Cove West NSW 2066
Phone: +61 2 9900 8400
NATA # 1261 Site # 18217

Brisbane
1/21 Smallwood Place
Murarrie QLD 4172
Phone: +61 7 3902 4600
NATA # 1261 Site # 20794

Perth 2/91 Leach Highway Kewdale WA 6105 Phone: +61 8 9251 9600 NATA # 1261 Site # 23736

Company Name:

JBS & G Australia (NSW) P/L

Address:

Level 1, 50 Margaret St

Sydney NSW 2000

Project Name:

MANLY VALE ASS

Project ID: 57312

Order No.: Report #:

676399

02 8245 0300

Phone: Fax:

Received: Sep 11, 2019 1:25 PM

Due: Sep 17, 2019

Priority: 5 Day
Contact Name: Alex Finney

Eurofins Analytical Services Manager: Ursula Long

Sample Detail Melbourne Laboratory - NATA Site # 1254 & 14271										
				271						
	ney Laboratory					Х	X			
	oane Laboratory n Laboratory - N					^				
	rnal Laboratory		<u> </u>							
No	Sample ID	Sample Date	Sampling Time	Matrix	LAB ID					
1	BH01_0.8-0.9	Sep 11, 2019		Soil	S19-Se16987	Х	Х			
2	BH03_0.6-0.7	Sep 11, 2019		Soil	S19-Se16988	Х	Х			
3	BH04_0.7-0.8	Sep 11, 2019		Soil	S19-Se16989	Х	Х			
4	BH06_0.6-0.7	Sep 11, 2019		Soil	S19-Se16990	Х	Х			
5	BH07_0.5-0.7	Sep 11, 2019		Soil	S19-Se16991	Х	Х			
Test	Counts					5	5			



JBS & G Australia (NSW) P/L Level 1, 50 Margaret St Sydney NSW 2000





NATA Accredited Accreditation Number 1261 Site Number 18217

Accredited for compliance with ISO/IEC 17025 – Testing The results of the tests, calibrations and/or measurements included in this document are traceable to Australian/national standards.

Attention: Alex Finney

Report 676399-S

Project name MANLY VALE ASS

Project ID 57312

Received Date Sep 11, 2019

Client Sample ID			BH01_0.8-0.9	BH03_0.6-0.7	BH04_0.7-0.8	BH06_0.6-0.7
Sample Matrix			Soil	Soil	Soil	Soil
Eurofins Sample No.			S19-Se16987	S19-Se16988	S19-Se16989	S19-Se16990
Date Sampled			Sep 11, 2019	Sep 11, 2019	Sep 11, 2019	Sep 11, 2019
Test/Reference	LOR	Unit				
SPOCAS Suite		-1				
pH-KCL	0.1	pH Units	6.7	6.6	9.1	5.7
pH-OX	0.1	pH Units	5.6	5.9	7.1	5.3
Acid trail - Titratable Actual Acidity	2	mol H+/t	< 2	< 2	< 2	13
Acid trail - Titratable Peroxide Acidity	2	mol H+/t	< 2	< 2	< 2	< 2
Acid trail - Titratable Sulfidic Acidity	2	mol H+/t	< 2	< 2	< 2	< 2
sulfidic - TAA equiv. S% pyrite	0.003	% pyrite S	< 0.003	< 0.003	< 0.003	0.020
sulfidic - TPA equiv. S% pyrite	0.02	% pyrite S	< 0.02	< 0.02	< 0.02	< 0.02
sulfidic - TSA equiv. S% pyrite	0.02	% pyrite S	< 0.02	< 0.02	< 0.02	< 0.02
Sulfur - KCl Extractable	0.02	% S	< 0.02	< 0.02	< 0.02	< 0.02
Sulfur - Peroxide	0.02	% S	0.08	< 0.02	< 0.02	0.05
Sulfur - Peroxide Oxidisable Sulfur	0.02	% S	0.08	< 0.02	< 0.02	0.05
acidity - Peroxide Oxidisable Sulfur	10	mol H+/t	51	< 10	< 10	33
HCI Extractable Sulfur Correction Factor	1	factor	2.0	2.0	2.0	2.0
HCI Extractable Sulfur	0.02	% S	n/a	n/a	n/a	n/a
Net Acid soluble sulfur	0.02	% S	n/a	n/a	n/a	n/a
Net Acid soluble sulfur - acidity units	10	mol H+/t	n/a	n/a	n/a	n/a
Net Acid soluble sulfur - equivalent S% pyrite ^{S02}	0.02	% S	n/a	n/a	n/a	n/a
Calcium - KCI Extractable	0.02	% Ca	0.29	0.03	0.07	0.11
Calcium - Peroxide	0.02	% Ca	0.24	0.07	0.20	0.15
Acid Reacted Calcium	0.02	% Ca	< 0.02	0.03	0.13	0.04
acidity - Acid Reacted Calcium	10	mol H+/t	< 10	17	67	20
sulfidic - Acid Reacted Ca equiv. S% pyrite	0.02	% S	< 0.02	0.03	0.11	0.03
Magnesium - KCI Extractable	0.02	% Mg	< 0.02	< 0.02	< 0.02	< 0.02
Magnesium - Peroxide	0.02	% Mg	0.04	< 0.02	< 0.02	< 0.02
Acid Reacted Magnesium	0.02	% Mg	0.04	< 0.02	< 0.02	< 0.02
acidity - Acid Reacted Magnesium	10	mol H+/t	32	< 10	< 10	< 10
sulfidic - Acid Reacted Mg equiv. S% pyrite	0.02	% S	0.05	< 0.02	< 0.02	< 0.02
Acid Neutralising Capacity (ANCE)	0.02	% CaCO3	n/a	n/a	0.37	n/a
Acid Neutralising Capacity - Acidity units (a-ANCE)	10	mol H+/t	n/a	n/a	73	n/a
Acid Neutralising Capacity - equivalent S% pyrite(s-ANCE)	0.02	% S	n/a	n/a	0.12	n/a
ANC Fineness Factor		factor	1.5	1.5	1.5	1.5
SPOCAS - Net Acidity (Sulfur Units)	0.02	% S	0.03	< 0.02	< 0.02	0.07
SPOCAS - Net Acidity (Acidity Units)	10	mol H+/t	17	< 10	< 10	46
SPOCAS - Liming rate	1	kg CaCO3/t	1.0	< 1	< 1	3.0



Client Sample ID Sample Matrix			BH01_0.8-0.9 Soil	BH03_0.6-0.7 Soil	BH04_0.7-0.8 Soil	BH06_0.6-0.7 Soil
Eurofins Sample No.			S19-Se16987	S19-Se16988	S19-Se16989	S19-Se16990
Date Sampled			Sep 11, 2019	Sep 11, 2019	Sep 11, 2019	Sep 11, 2019
Test/Reference	LOR	Unit				
Extraneous Material						
<2mm Fraction	0.005	g	90	130	130	110
>2mm Fraction	0.005	g	< 0.005	< 0.005	< 0.005	< 0.005
Analysed Material	0.1	%	100	100	100	100
Extraneous Material	0.1	%	< 0.1	< 0.1	< 0.1	< 0.1
		·				
% Moisture	1	%	40	15	14	16

Client Sample ID			BH07_0.5-0.7
Sample Matrix			Soil
Eurofins Sample No.			S19-Se16991
Date Sampled			Sep 11, 2019
Test/Reference	LOR	Unit	
SPOCAS Suite			
pH-KCL	0.1	pH Units	5.7
pH-OX	0.1	pH Units	5.4
Acid trail - Titratable Actual Acidity	2	mol H+/t	13
Acid trail - Titratable Peroxide Acidity	2	mol H+/t	< 2
Acid trail - Titratable Sulfidic Acidity	2	mol H+/t	< 2
sulfidic - TAA equiv. S% pyrite	0.003	% pyrite S	0.020
sulfidic - TPA equiv. S% pyrite	0.02	% pyrite S	< 0.02
sulfidic - TSA equiv. S% pyrite	0.02	% pyrite S	< 0.02
Sulfur - KCl Extractable	0.02	% S	< 0.02
Sulfur - Peroxide	0.02	% S	0.05
Sulfur - Peroxide Oxidisable Sulfur	0.02	% S	0.05
acidity - Peroxide Oxidisable Sulfur	10	mol H+/t	31
HCI Extractable Sulfur Correction Factor	1	factor	2.0
HCI Extractable Sulfur	0.02	% S	n/a
Net Acid soluble sulfur	0.02	% S	n/a
Net Acid soluble sulfur - acidity units	10	mol H+/t	n/a
Net Acid soluble sulfur - equivalent S% pyrite ^{S02}	0.02	% S	n/a
Calcium - KCI Extractable	0.02	% Ca	0.23
Calcium - Peroxide	0.02	% Ca	0.15
Acid Reacted Calcium	0.02	% Ca	< 0.02
acidity - Acid Reacted Calcium	10	mol H+/t	< 10
sulfidic - Acid Reacted Ca equiv. S% pyrite	0.02	% S	< 0.02
Magnesium - KCI Extractable	0.02	% Mg	< 0.02
Magnesium - Peroxide	0.02	% Mg	< 0.02
Acid Reacted Magnesium	0.02	% Mg	< 0.02
acidity - Acid Reacted Magnesium	10	mol H+/t	< 10
sulfidic - Acid Reacted Mg equiv. S% pyrite	0.02	% S	< 0.02
Acid Neutralising Capacity (ANCE)	0.02	% CaCO3	n/a
Acid Neutralising Capacity - Acidity units (a-ANCE)	10	mol H+/t	n/a
Acid Neutralising Capacity - equivalent S% pyrite(s-ANCE)	0.02	% S	n/a
ANC Fineness Factor		factor	1.5
SPOCAS - Net Acidity (Sulfur Units)	0.02	% S	0.07
SPOCAS - Net Acidity (Acidity Units)	10	mol H+/t	45
SPOCAS - Liming rate	1	kg CaCO3/t	3.0



Client Sample ID Sample Matrix			BH07_0.5-0.7 Soil
Eurofins Sample No.			S19-Se16991
Date Sampled			Sep 11, 2019
Test/Reference	LOR	Unit	
Extraneous Material			
<2mm Fraction	0.005	g	120
>2mm Fraction	0.005	g	< 0.005
Analysed Material	0.1	%	100
Extraneous Material	0.1	%	< 0.1
		·	
% Moisture	1	%	22



Sample History

Where samples are submitted/analysed over several days, the last date of extraction and analysis is reported.

A recent review of our LIMS has resulted in the correction or clarification of some method identifications. Due to this, some of the method reference information on reports has changed. However, no substantive change has been made to our laboratory methods, and as such there is no change in the validity of current or previous results.

If the date and time of sampling are not provided, the Laboratory will not be responsible for compromised results should testing be performed outside the recommended holding time.

Description	Testing Site	Extracted	Holding Time
SPOCAS Suite			
SPOCAS Suite	Brisbane	Sep 12, 2019	6 Week
- Method: LTM-GEN-7050			
Extraneous Material	Brisbane	Sep 12, 2019	6 Week
- Method: LTM-GEN-7050/7070			
% Moisture	Brisbane	Sep 11, 2019	14 Days

⁻ Method: LTM-GEN-7080 Moisture



ABN - 50 005 085 521 e.mail : EnviroSales@eurofins.com web : www.eurofins.com.au

Melbourne 6 Monterey Road Dandenong South VIC 3175 Phone: +61 3 8564 5000

NATA # 1261 Site # 1254 & 14271 Sydney Unit F3, Building F 16 Mars Road Lane Cove West NSW 2066 Phone: +61 2 9900 8400 NATA # 1261 Site # 18217

Brisbane 1/21 Smallwood Place Murarrie QLD 4172 Phone: +61 7 3902 4600 NATA # 1261 Site # 20794

Perth 2/91 Leach Highway Kewdale WA 6105 Phone: +61 8 9251 9600 NATA # 1261 Site # 23736

Company Name:

JBS & G Australia (NSW) P/L

Address:

Level 1, 50 Margaret St

Sydney

NSW 2000

Project Name:

MANLY VALE ASS

Project ID: 57312 Order No.:

Report #:

676399 02 8245 0300

Phone: Fax:

Received: Sep 11, 2019 1:25 PM

Due: Sep 17, 2019 Priority: 5 Day

Contact Name: Alex Finney

Eurofins Analytical Services Manager: Ursula Long

		Sa	mple Detail			SPOCAS Suite	Moisture Set
Melb	ourne Laborato	ory - NATA Site	# 1254 & 142	.71			
Sydr	ey Laboratory	- NATA Site # 1	8217				
Brist	oane Laboratory	y - NATA Site #	20794			Х	Х
Pertl	Laboratory - N	IATA Site # 237	36				
Exte	rnal Laboratory			1			
No	Sample ID	Sample Date	Sampling Time	Matrix	LAB ID		
1	BH01_0.8-0.9	Sep 11, 2019		Soil	S19-Se16987	Х	Х
2	BH03_0.6-0.7	Sep 11, 2019		Soil	S19-Se16988	Х	Х
3	BH04_0.7-0.8	Sep 11, 2019		Soil	S19-Se16989	Х	Χ
4	BH06_0.6-0.7	Sep 11, 2019		Soil	S19-Se16990	Х	Х
5	BH07_0.5-0.7	Sep 11, 2019		Soil	S19-Se16991	Х	Х
Test	Counts					5	5



Internal Quality Control Review and Glossary

General

- 1. Laboratory QC results for Method Blanks, Duplicates, Matrix Spikes, and Laboratory Control Samples follows guidelines delineated in the National Environment Protection (Assessment of Site Contamination) Measure 1999, as amended May 2013 and are included in this QC report where applicable. Additional QC data may be available on request.
- 2. All soil/sediment/solid results are reported on a dry basis, unless otherwise stated.
- 3. All biota/food results are reported on a wet weight basis on the edible portion, unless otherwise stated.
- 4. Actual LORs are matrix dependant. Quoted LORs may be raised where sample extracts are diluted due to interferences.
- 5. Results are uncorrected for matrix spikes or surrogate recoveries except for PFAS compounds.
- 6. SVOC analysis on waters are performed on homogenised, unfiltered samples, unless noted otherwise.
- 7. Samples were analysed on an 'as received' basis.
- 8. Information identified on this report with blue colour, indicates data provided by customer, that may have an impact on the results.
- 9. This report replaces any interim results previously issued.

Holding Times

Please refer to 'Sample Preservation and Container Guide' for holding times (QS3001).

For samples received on the last day of holding time, notification of testing requirements should have been received at least 6 hours prior to sample receipt deadlines as stated on the SRA.

If the Laboratory did not receive the information in the required timeframe, and regardless of any other integrity issues, suitably qualified results may still be reported.

Holding times apply from the date of sampling, therefore compliance to these may be outside the laboratory's control.

For VOCs containing vinyl chloride, styrene and 2-chloroethyl vinyl ether the holding time is 7 days however for all other VOCs such as BTEX or C6-10 TRH then the holding time is 14 days.

**NOTE: pH duplicates are reported as a range NOT as RPD

Units

mg/kg: milligrams per kilogram ug/L: micrograms per litre ug/L: micrograms per litre

org/100mL: Organisms per 100 millilitres NTU: Nephelometric Turbidity Units MPN/100mL: Most Probable Number of organisms per 100 millilitres

Terms

Dry Where a moisture has been determined on a solid sample the result is expressed on a dry basis.

LOR Limit of Reporting

SPIKE Addition of the analyte to the sample and reported as percentage recovery.

RPD Relative Percent Difference between two Duplicate pieces of analysis.

LCS Laboratory Control Sample - reported as percent recovery.

CRM Certified Reference Material - reported as percent recovery.

Method Blank In the case of solid samples these are performed on laboratory certified clean sands and in the case of water samples these are performed on de-ionised water.

Surr - Surrogate The addition of a like compound to the analyte target and reported as percentage recovery.

Duplicate A second piece of analysis from the same sample and reported in the same units as the result to show comparison.

USEPA United States Environmental Protection Agency

APHA American Public Health Association
TCLP Toxicity Characteristic Leaching Procedure

COC Chain of Custody
SRA Sample Receipt Advice

QSM US Department of Defense Quality Systems Manual Version 5.3

CP Client Parent - QC was performed on samples pertaining to this report

NCP Non-Client Parent - QC performed on samples not pertaining to this report, QC is representative of the sequence or batch that client samples were analysed within.

TEQ Toxic Equivalency Quotient

QC - Acceptance Criteria

RPD Duplicates: Global RPD Duplicates Acceptance Criteria is 30% however the following acceptance guidelines are equally applicable:

Results <10 times the LOR : No Limit

Results between 10-20 times the LOR : RPD must lie between 0-50% $\,$

Results >20 times the LOR : RPD must lie between 0-30%

Surrogate Recoveries: Recoveries must lie between 20-130% Phenols & 50-150% PFASs

PFAS field samples that contain surrogate recoveries in excess of the QC limit designated in QSM 5.3 where no positive PFAS results have been reported have been reviewed and no data was affected.

 $WA\ DWER\ (n=10):\ PFBA,\ PFPeA,\ PFHxA,\ PFHpA,\ PFOA,\ PFBS,\ PFHxS,\ PFOS,\ 6:2\ FTSA,\ 8:2\ FTSA,\ 6:2\ FTSA$

QC Data General Comments

- 1. Where a result is reported as a less than (<), higher than the nominated LOR, this is due to either matrix interference, extract dilution required due to interferences or contaminant levels within the sample, high moisture content or insufficient sample provided.
- 2. Duplicate data shown within this report that states the word "BATCH" is a Batch Duplicate from outside of your sample batch, but within the laboratory sample batch at a 1:10 ratio. The Parent and Duplicate data shown is not data from your samples.
- 3. Organochlorine Pesticide analysis where reporting LCS data, Toxaphene & Chlordane are not added to the LCS.
- 4. Organochlorine Pesticide analysis where reporting Spike data, Toxaphene is not added to the Spike.
- 5. Total Recoverable Hydrocarbons where reporting Spike & LCS data, a single spike of commercial Hydrocarbon products in the range of C12-C30 is added and it's Total Recovery is reported in the C10-C14 cell of the Report.
- 6. pH and Free Chlorine analysed in the laboratory Analysis on this test must begin within 30 minutes of sampling. Therefore laboratory analysis is unlikely to be completed within holding time.

 Analysis will begin as soon as possible after sample receipt.
- 7. Recovery Data (Spikes & Surrogates) where chromatographic interference does not allow the determination of Recovery the term "INT" appears against that analyte.
- 8. Polychlorinated Biphenyls are spiked only using Aroclor 1260 in Matrix Spikes and LCS.
- 9. For Matrix Spikes and LCS results a dash " -" in the report means that the specific analyte was not added to the QC sample.
- 10. Duplicate RPDs are calculated from raw analytical data thus it is possible to have two sets of data.



Quality Control Results

Test	Lab Sample ID	QA Source	Units	Result 1			Acceptance Limits	Pass Limits	Qualifying Code
Duplicate									
SPOCAS Suite				Result 1	Result 2	RPD			
pH-KCL	S19-Se16990	CP	pH Units	5.7	5.6	1.0	30%	Pass	
pH-OX	S19-Se16990	CP	pH Units	5.3	5.3	<1	30%	Pass	
Acid trail - Titratable Actual Acidity	S19-Se16990	CP	mol H+/t	13	14	6.0	30%	Pass	
Acid trail - Titratable Peroxide Acidity	S19-Se16990	СР	mol H+/t	< 2	< 2	<1	30%	Pass	
Acid trail - Titratable Sulfidic Acidity	S19-Se16990	CP	mol H+/t	< 2	< 2	<1	30%	Pass	
sulfidic - TAA equiv. S% pyrite	S19-Se16990	CP	% pyrite S	0.020	0.020	6.0	30%	Pass	
sulfidic - TPA equiv. S% pyrite	S19-Se16990	CP	% pyrite S	< 0.02	< 0.02	<1	30%	Pass	
sulfidic - TSA equiv. S% pyrite	S19-Se16990	CP	% pyrite S	< 0.02	< 0.02	<1	30%	Pass	
Sulfur - KCl Extractable	S19-Se16990	CP	% S	< 0.02	< 0.02	<1	30%	Pass	
Sulfur - Peroxide	S19-Se16990	CP	% S	0.05	0.05	2.0	30%	Pass	
Sulfur - Peroxide Oxidisable Sulfur	S19-Se16990	СР	% S	0.05	0.05	2.0	30%	Pass	
acidity - Peroxide Oxidisable Sulfur	S19-Se16990	СР	mol H+/t	33	34	2.0	30%	Pass	
HCI Extractable Sulfur	S19-Se16990	СР	% S	n/a	n/a	n/a	30%	Pass	
Net Acid soluble sulfur	S19-Se16990	СР	% S	n/a	n/a	n/a	30%	Pass	
Net Acid soluble sulfur - acidity units	S19-Se16990	СР	mol H+/t	n/a	n/a	n/a	30%	Pass	
Net Acid soluble sulfur - equivalent S% pyrite	S19-Se16990	СР	% S	n/a	n/a	n/a	30%	Pass	
Calcium - KCI Extractable	S19-Se16990	CP	% Ca	0.11	0.12	3.0	30%	Pass	
Calcium - Peroxide	S19-Se16990	CP	% Ca	0.15	0.16	3.0	30%	Pass	
Acid Reacted Calcium	S19-Se16990	CP	% Ca	0.04	0.04	3.0	30%	Pass	
acidity - Acid Reacted Calcium	S19-Se16990	CP	mol H+/t	20	20	3.0	30%	Pass	
sulfidic - Acid Reacted Ca equiv. S% pyrite	S19-Se16990	СР	% S	0.03	0.03	3.0	30%	Pass	
Magnesium - KCI Extractable	S19-Se16990	CP	% Mg	< 0.02	< 0.02	<1	30%	Pass	
Magnesium - Peroxide	S19-Se16990	CP	% Mg	< 0.02	< 0.02	<1	30%	Pass	
Acid Reacted Magnesium	S19-Se16990	CP	% Mg	< 0.02	< 0.02	<1	30%	Pass	
acidity - Acid Reacted Magnesium	S19-Se16990	CP	mol H+/t	< 10	< 10	<1	30%	Pass	
sulfidic - Acid Reacted Mg equiv. S% pyrite	S19-Se16990	СР	% S	< 0.02	< 0.02	<1	30%	Pass	
Acid Neutralising Capacity (ANCE)	S19-Se16990	CP	% CaCO3	n/a	n/a	n/a	30%	Pass	
Acid Neutralising Capacity - Acidity units (a-ANCE)	S19-Se16990	СР	mol H+/t	n/a	n/a	n/a	30%	Pass	
ANC Fineness Factor	S19-Se16990	CP	factor	1.5	1.5	<1	30%	Pass	
SPOCAS - Liming rate	S19-Se16990	CP	kg CaCO3/t	3.0	4.0	3.0	30%	Pass	
Duplicate									
				Result 1	Result 2	RPD			
% Moisture	S19-Se16990	CP	%	16	17	10	30%	Pass	



Comments

Sample Integrity

Custody Seals Intact (if used)

Attempt to Chill was evident

Yes
Sample correctly preserved

Appropriate sample containers have been used

Yes
Sample containers for volatile analysis received with minimal headspace

Yes
Samples received within HoldingTime

Yes
Some samples have been subcontracted

No

Qualifier Codes/Comments

Code Description

S02 Retained Acidity is Reported when the pHKCl is less than pH 4.5

Authorised By

Ursula Long Analytical Services Manager

Myles Clark Senior Analyst-SPOCAS (QLD)

J. Julian

Glenn Jackson

General Manager

Final report - this Report replaces any previously issued Report

- Indicates Not Requested
- * Indicates NATA accreditation does not cover the performance of this service

Measurement uncertainty of test data is available on request or please click here.

Eurofins shall not be liable for loss, cost, damages or expenses incurred by the client, or any other person or company, resulting from the use of any information or interpretation given in this report. In no case shall Eurofins be liable for consequential damages including, but not limited to, lost profits, damages for failure to meet deadlines and lost production arising from this report. This document shall not be reproduced except in full and relates only to the items tested. Unless indicated otherwise, the tests were performed on the samples as received.

Page 8 of 8